

# Post spill monitoring and assessment: preparedness is key

Dr Sue Ware





Together we are working for a sustainable blue future





## **Risks: What Do We Need to Prepare For?**

Whilst the number of shipping related pollution incidents has decreased in recent decades, there is still the potential for occasional large, high-profile incidents.

#### Risk assessment:

- Hazards?
- Probabilities?
- Consequences?











# **Hazards: Recent Examples**

- Oil (VLSFO): Mauritius
- Plastic Pellets: Sri Lanka









## **Preparedness: Key Steps**

Once risk has been established:

- Strategy
- Operational planning
- Equipment
- Information repository







## **Preparedness Matrix**

### Principle

**Preparedness Level** 

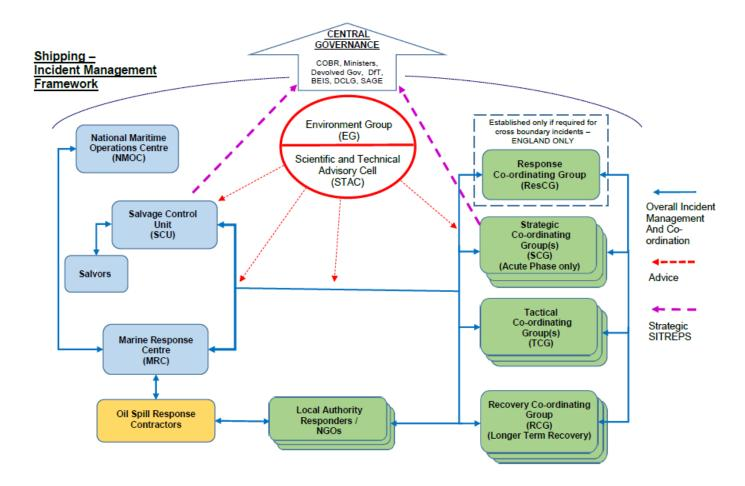
(Levels 1-5)

- 1. Scientific Guidance
- 2. Skills & Knowledge
- 3. Equipment
- 4. Funding
- 5. Responsibility & Management
- 6. Integration & Coordination
- 7. Support & Buy In
- 8. Practise





## Strategy: Roles & Responsibilities







## Preparedness: in practise

- Capability/Capacity assessment
- ID knowledge gaps, prioritise knowledge sharing
- Operational planning & exercising













## 'Best Practise': Initial Response

Mitigation

Clean up

Wildlife Response









## 'Best Practise': Monitoring

Pre-incident baseline information

- Sample collection
- Sample analysis
- Indicators & end points










## **Repository of Information**

Spatial/temporal distribution of important resources:

- Commercial fisheries & aquaculture facilities
- Conservation habitats & species
- Recreation & tourism amenities













### **Vulnerable Resources**

- Bathing waters (source: <u>https://environment.data.gov.uk/bwq/profiles/</u>);
- Commercial fish and shellfish resources (source: Local Inshore Fisheries and Conservation Authority (IFCA), Food Standards Agency (FSA);
- Conservation features (habitats & species)
  (source: Statutory Nature Conservation Bodies
  (SNCBs) e.g., Natural England
  (http://www.natureonthemap.naturalengland.org.uk/magicmap.
  aspx), the Joint Nature Conservation Committee (JNCC)).












## **Repository of Information**

### Fate & transport models:

Access to input information

# Sensitivity & vulnerability indices:

e.g., Seabird Oil
 Sensitivity Index (SOSI)





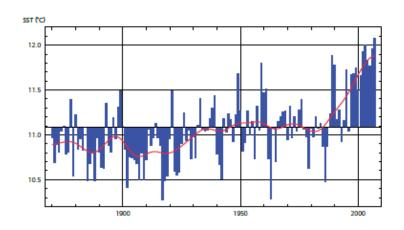




## **Data for Modelling**

# Prevailing environmental conditions:

- Sea temperature/salinity (sources: drifting/moored buoys, vessels e.g., ferrybox, coastal stations, earth observation (EO) data);
- Sea state/waves/wind (sources: satellite altimetry, moored buoys (e.g., wavenet);
- Suspended particulate matter (SPM)
   (sources: secchi disk data, EO data);
- Currents/tides (sources: in situ observations e.g., ADCP, predictive models).
















## **Repository of Information**

#### **Standard Operating Procedures:**

- Sample collection;
- Sample analysis;
- Reporting

'Collect once, use many times'















## 'Practise Makes Perfect' (Almost...)

### **Exercising & lessons learned:**

- Practise without the pressure;
- Identify gaps;
- Prioritise capability
   & capacity building.











# 'Thankyou for Listening'

suzanne.ware@cefas.co.uk





